

European Green Belt Association
Petko Tzvetkov (BBF)









### Vision for the European Green Belt Initiative

The European Green Belt, our shared **natural heritage** along the line of the former Iron Curtain, is to be conserved and restored to function as an **ecological network** connecting **high-value natural** and **cultural landscapes**, whilst respecting the economic, social and cultural needs of local communities.



### **Spatial reference area of the European Green Belt**

### Developed

- by EuroNatur in close cooperation with the Board of the European Green Belt Association
- in the frame of the project R+D "The European Green Belt as a part of the Green Infrastructure" financially supported by the German Federal Agency for Nature Conservation with funds of the German Federal Ministry for the Environment, Nature Conservation and Nuclear Safety



### The spatial reference area is a...

- Geographical localization of the European Green Belt
- Identified action space, in which activities of the Initiative are concentrated
- Tool to secure support and identification of local people/stakeholder
- Instrument to support the work along the European Green Belt, e.g. implement analyses and Green Infrastructure
- → The reference area may be narrowed down or widened



### **Challenges**

- Reflect the uniqueness of the European Green Belt,
   i.e. clear connection to the Iron Curtain heritage
- NOT to create a new "border"
- Coherent approach for four different regions
- Simple to understand and implement
  - Understandable without map/GIS
  - Easy to communicate
  - Available data
  - Effort/resources



# Process of developing the spatial reference area of the European Green Belt





#### **Process: Presentation and Discussion**

- 9<sup>th</sup> Pan-European Green Belt Conference in October 2016 (Koli)
- Board meetings of the European Green Belt Association
- Coordination with Regional Coordinators
- Coordination with Board members from each region
- Balkan Green Belt Regional Conference in June 2018
- 10th Pan-European Green Belt Conference in October 2018



#### **Process: Identification of criteria**

- Selection of distinction criteria with focus on connectivity
  - Reasonable to include protected areas
  - Space between protected areas also of special important for an ecological network

The criteria "protected areas" and "administrative units"
 were identified



#### **Process: Identification of criteria**

#### **Protected Areas**

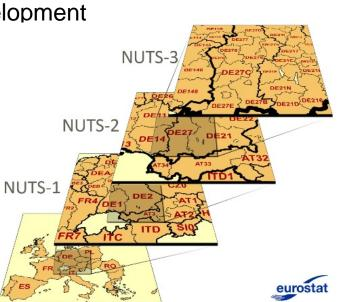
Reference to the natural environment

 Consider functional coherent units in the landscape (important starting points / core for the development of connectivity in the landscape)

#### **Administrative units**

- Identification of decision makers, etc.
- Spatial planning
- Adressing people in concrete terms







**Process: Identification of criteria** 

#### **Administrative units**

- Analysis show that Municipalities (LAU 2) are most appropriate
- Size of units of LAU 2 (Municipalities) is quite different in the 24 countries → necessary to select not only the unit directly adjacent to the former Iron Curtain but also subsequent units

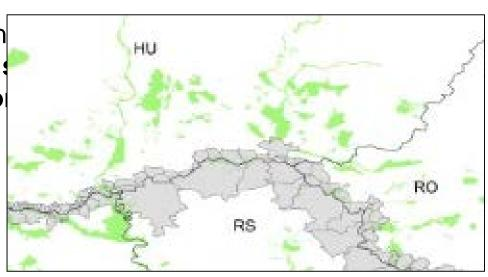


**Process: Identification of criteria** 

#### **Administrative units**

Analysis show that Municipalities (LAU 2) are most appropriate

Size of units of LAU 2 (Mun countries → necessary to adjacent to the former Iro





**Process: Identification of criteria** 

#### **Protected Areas**

 In some countries the protected areas have a great extent and reach far into the interior of the country 

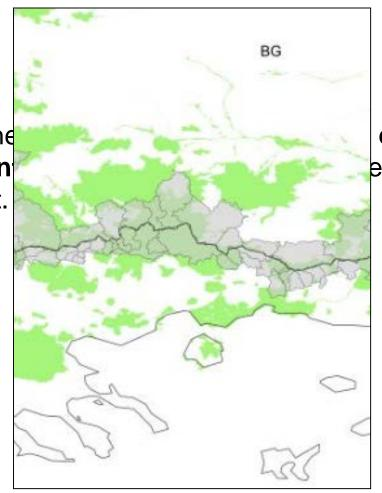
it is necessary to define a certain limit.



### **Process: Identification of criteria**

#### **Protected Areas**

 In some countries the reach far into the in define a certain limit.



extent and ecessary to



#### **Process: Identification of criteria**

- A third criterion "distance to the border" is necessary, in order to select the protected areas and the municipalities spatially connected to EGB
- Assessment of former border situation made in order to identify distance for each region
- → 10 km distance to border for Baltic (land), 22,2 km (sea)
- → 5 km distance to border for Central Europe
- → 25 km distance to the border for Balkan
- → Fennoscandia not decided yet



# Result of developing the spatial reference area of the European Green Belt



### Definition of draft indicative spatial reference area of the EGB

- the total area of municipalities located directly or with their midpoint within a corridor of 10 km (Baltic, terrestrial), 20 km (Central), 50 km (Balkan) km around the European Green Belt Line
- the total area of protected areas (all categories) located with their midpoint within a corridor of 10 km (Baltic, terrestrial), 20 km (Central), 50 km (Balkan) around the European Green Belt Line
- Baltic Sea coastal waters seawards: 12 nautical miles (22,2 km) from the baseline (according to the definition of territorial waters of the 1982 United Nations Convention on the Law of the Sea)
- Other coastal waters: until a distance of 5 km from the coast



### Definition of draft indicative spatial reference area of the EGB

Map



### Objective of draft indicative spatial reference area of the EGB

- The spatial reference area of the European Green Belt specifies its spatial location.
- The spatial reference area of the European Green Belt defines the area where the activities of the initiative are concentrated.
- The purpose of the spatial reference area is to support the work of the European Green Belt Association and the European Green Belt Initiative, e.g. as a base for analysis and implementation of connectivity and Green Infrastructure.
- Naturally, this reference area may be narrowed down or widened according to specific questions.



### Draft indicative spatial reference area of the EGB

### Outlook

- Presentation and endorsement through participants Pan-European Green Belt Conference 2018
- Endorsement through General Assembly European Green Belt Association 2018
- Published as draft indicative map (e.g. website)
- Test draft indicative map of the spatial reference area of the European Green Belt in order to derive results from analysis and to gain experience on opportunities and challenges
- Review after specific time



### Draft indicative spatial reference area of the EGB

**Questions** 

**Comments**